ROAD DENSITY NOT A MAJOR DRIVER OF RED-EARED SLIDER (*TRACHEMYS SCRIPTA ELEGANS*) POPULATION DEMOGRAPHICS IN THE LOWER RIO GRANDE VALLEY OF TEXAS

IVANA MALI¹, BRIAN E. DICKERSON², DONALD J. BROWN¹, JAMES R. DIXON³, AND MICHAEL R. J. FORSTNER^{1,4}

¹Department of Biology, Texas State University, 601 University Drive, San Marcos, Texas 78666 USA ²USDA Forest Service, Rocky Mountain Research Station, 8221 South Highway 16, Rapid City, South Dakota 57702 USA ³Department of Wildlife and Fisheries Sciences, Texas A&M University, College Station, Texas 77843 USA ⁴Corresponding author e-mail: im1040@txstate.edu; mf@txstate.edu

Abstract.—In recent years there have been concerns over the conservation and management of freshwater turtle populations in the state of Texas. In 2008 and 2009, we completed several investigations addressing anthropogenic impacts on freshwater turtles in the Lower Rio Grande Valley (LRGV) of Texas. Here, we use a model selection approach within an information-theoretic framework and simple linear regressions to investigate effects of road density and number of surrounding water bodies on relative abundance and sex ratio of Red-eared Sliders (*Trachemys scripta elegans*). We sampled 36 sites across three counties in the LRGV. We used a GIS (Geographic Information System) and county road maps to estimate the total length of road within 1 km radius circular buffers centered on the midpoint of trap lines at each site and hydrology maps to estimate number of water bodies within the 1 km buffer. Based on model selection results, the number of surrounding water bodies best explained the relative abundance of turtles, while road density best explained sex ratio differences. However, predictors in both models showed little explanatory power. Our failure to identify road density as a strong predictor of decreased turtle abundance gives additional weight to conclusions drawn from our recent work that suggested declines of Red-eared Sliders in the LRGV are due to commercial harvest and land use changes.

Key Words.-conservation; GIS; human impacts; turtles; urbanization

INTRODUCTION

A variety of anthropogenic factors are known to influence semi-aquatic freshwater turtle populations. Arguably the most pervasive threats to freshwater turtles across the world are habitat loss, degradation, and fragmentation (Klemens 2000). Landscape alterations can influence spatial and temporal habitat availability and quality, with significant impacts on turtle population dynamics (Marchand and Litvaitis 2004; Ryan et al. 2008; DeCatanzaro and Chow-Fraser 2010). The influence of roads on populations, communities, and ecosystems has been of interest to ecologists for nearly a century (e.g., Stoner 1925; Oxley et al. 1974; Foster and Humphrey 1995; Carr and Fahrig 2001; Langen et al. 2009). Forman (2000) estimated that 19% of the United States is ecologically affected by roads. The affected area today is undoubtedly even larger because road networks continue to grow (e.g., the total length of public roads increased from 6,187,082 km in 1990 to 6,507,834 km in 2009; U.S. Department of Transportation. 2011. Highway Statistics 2009. http://fhwa.dot.gov/policyinformation/statistics/2009/vm t422.cfm [Accessed 15 November 2011]). Road ecologists recognize that roads link together landscapes for humans, but fragment them for other organisms (Forman and Sperling 2003). Roads can impact both abiotic (e.g., hydrology, erosion, and sound) and biotic (e.g., species behavior and survivorship) ecosystem parameters (Coffin 2007). Roads can affect wildlife populations through direct road mortality or road avoidance, which in turn can alter population connectivity and demographics (Forman and Alexander 1998; Trombulak and Fissell 2000).

Turtles are thought to be particularly vulnerable to road mortality because of their relatively slow travel speeds (Ashley and Robinson 1996; Steen and Gibbs 2004; Szerlag and McRobert 2006). Semi-aquatic turtles move across landscapes in search of mates, food resources, nesting sites, and suitable aquatic habitats (Graham et al. 1996; Aresco 2005; Andrews et al. 2008; Roe et al. 2009, 2011). Adults are more likely to make overland movements than juveniles (Gibbons et al. 1990). Thus, we would expect that adults are more susceptible to road mortality. This is particularly detrimental given that population persistence for many freshwater turtle species is dependent upon high adult survivorship (Congdon et al. 1993, 1994).

Several studies concluded that male turtles travel over land more than females (Morreale et al. 1984; Tuberville et al. 1996), while others concluded that females moved more than males due to nesting migrations (Steen and Gibbs 2004; Aresco 2005; Gibbs and Steen 2005). Further, with respect to inter-pond movement, House et al. (2010) found no difference between the movement of males and females or adults and juveniles. Despite equivocal conclusions about movement rates, it is generally accepted that female turtles are particularly susceptible to road mortality because they tend to be attracted to open nesting habitats along roads (Haxton 2000; Steen and Gibbs 2004; Aresco 2005; Steen et al. 2006; Szerlag and McRobert 2006). When populationlevel road impacts are detected, the typical effects include reduction in turtle abundances (Rvan et al. 2008), male-biased sex ratios (Aresco 2005; Gibbs and Steen 2005; Patrick and Gibbs 2010), and reduction in mean turtle size due to adult-biased mortality (Patrick and Gibbs, 2010).

Land cover and number of water bodies surrounding the focal area of interest can affect animal movement. For example, Langen et al. (2009) found that number of surrounding water bodies increased movement, and as a consequence, increased the probability of road mortality Beaudry et al. (2008) found that for amphibians. clustered wetlands can create road mortality hotspots for semi-aquatic turtles due to high levels of movement among the wetlands. Other studies have found high levels of turtle movement among wetland complexes, with movement rates declining as wetland distance increased (Bowne et al. 2006; Roe et al. 2009). Thus, if inter-pond movement rates are not affected by the presence of roads, we would expect the potential for road mortality to increase as number of nearby water bodies increases.

In 2008 and 2009, we investigated anthropogenic impacts on freshwater turtles in the Lower Rio Grande Valley (LRGV) of Texas, with the goal of providing useful information for managing freshwater turtles in the state (Brown et al. 2011: Brown et al. 2012). То increase our understanding of anthropogenic impacts on freshwater turtles in the LRGV, in this study we investigated relationships between roads and turtle demographics. We focused on the Red-eared Slider (Trachemys scripta elegans), the most abundant freshwater turtle species in the LRGV. We tested for relationships between road density and sex ratio, relative abundance, and mean size (i.e., straight line carapace length). Based on previous research, we hypothesized that as road density increased, sex ratios would become more male-biased. We also hypothesized that total number of captures as well as total female captures would decrease with increased road density. Finally, we hypothesized that the mean size of adult males and females would decrease as road density increased.

MATERIALS AND METHODS

Study sites .-- This study was conducted in three counties of the LRGV of Texas: Cameron, Hidalgo, and Willacy. We used a Geographic Information System (GIS; ArcMap 9.3.1, ESRI, Redlands, California, USA) to locate sites that spanned the distribution of road densities in the study area. We obtained GIS layers containing water bodies and roads from the Texas Natural Resources Information System (available at http://www.tnris.org/). After identifying potentially suitable sampling sites through GIS, we ground-truthed sites and sought permission to trap turtles. We selected sites if they contained water and we were able to access them. Further, to account for any inherent county-level differences that could bias results, we selected sites that encompassed the full distribution of road densities within each county and sampled 12 sites per county (Table 1; Fig. 1). Ultimately, we trapped turtles at 36 sites across the three counties, including 26 ponds and 10 canals.

Methods.---We conducted this study between May and July of 2009. We trapped turtles using 76.2 cm diameter hoop nets baited with canned fish, fresh fish, or shrimp. We standardized trapping effort at 50 trap days per site and checked traps daily. For all turtles captured, we recorded sex, took standard measurements, and marked individuals for future identification. We determined sex using secondary sexual characteristics. Male Red-eared Sliders have elongated foreclaws and an anal opening on the tail that extends past the edge of the carapace, while adult females lack these characteristics (Ernst and Lovich 2009). When plastron length (PL) was < 100 mm, we considered the turtles to be juveniles (Gibbons and Greene 1990). We measured carapace length and width, plastron length and width, and body depth using Haglof calipers accurate to 1.0 mm (Haglof, Madison, Mississippi, USA). We estimated mass using Pesola precision scales accurate to 20 g (Pesola, Baar, Switzerland). We individually marked turtles using carapace notches (Cagle 1939).

We used a GIS and county road maps from 2009 retrieved from the Topologically Integrated Geographic Encoding and Referencing system (TIGER) to estimate the road density at each site. Distances traveled overland can vary greatly among semi-aquatic turtle species (Steen et al. 2012). Therefore, species-specific movement patterns should determine the scale at which land must be characterized to better understand landscape impacts on populations (Wiens 1989). Redeared Sliders are one of the more vagile semi-aquatic turtle species. They can disperse great distances, with some nesting females traveling up to 1,400 m (Steen et al. 2012), but typical home-range sizes are < 1 km² (Schubauer et al. 1990; Ernst and Lovich 2009).

County	Road density (km/km ²)	Number of surrounding water bodies	Water body type	
Cameron	0.69	6	Pond	
Cameron	0.99	1	Pond	
Cameron	1.32	2	Pond	
Cameron	1.94	7	Canal	
Cameron	3.43	2	Pond	
Cameron	3.54	10	Pond	
Cameron	4.54	6	Pond	
Cameron	5.17	2	Pond	
Cameron	6.15	12	Pond	
Cameron	9.03	1	Canal	
Cameron	10.01	12	Pond	
Cameron	11.81	9	Canal	
Hidalgo	1.95	2	Canal	
Hidalgo	2.02	7	Canal	
Hidalgo	2.13	8	Pond	
Hidalgo	2.43	6	Pond	
Hidalgo	2.62	6	Pond	
Hidalgo	3.79	2	Pond	
Hidalgo	5.29	5	Pond	
Hidalgo	5.91	9	Pond	
Hidalgo	5.98	4	Pond	
Hidalgo	6.2	8	Pond	
Hidalgo	7.87	4	Canal	
Hidalgo	11.31	2	Pond	
Willacy	1.34	7	Pond	
Willacy	1.43	2	Canal	
Willacy	1.47	2	Canal	
Willacy	1.62	1	Pond	
Willacy	2.32	0	Canal	
Willacy	2.79	2	Pond	
Willacy	3.56	3	Pond	
Willacy	3.97	1	Canal	
Willacy	4.83	4	Pond	
Willacy	7.13	1	Pond	
Willacy	7.64	1	Pond	
Willacy	9.73	3	Pond	

TABLE 1. Site information for water bodies included in this investigation of road impacts on Red-eared Slider (*Trachemys scripts elegans*) population demographics in the Lower Rio Grande Valley of Texas (LRGV), including county, road density (km/km²) within a 1-km radius buffer, number of surrounding water bodies within the same buffer, and water body type (pond or canal).

Therefore, we created 1 km radius circular buffers centered on the midpoint of the trap line at each site. The majority of sites were at least 2 km apart to maintain spatial independence of both predictor and response However, in Willacy County the number of data. accessible sites with high road densities we found to be more limited. Five sites in this county were > 1 km but < 2 km apart from another sampled water body, and thus road density data were not independent for these sites, as the buffers shared some roads. Using Hawth's analysis tools (available at: http://www.spatialecology.com/ htools/download.php), we calculated the total road length within each buffer which represented the road density near each site. The TIGER files classified roads into primary interstate and state highways, secondary state and county highways, local neighborhood and rural roads, vehicular trail roads, and driveway roads. In our analyses, highway roads accounted for over 80% of road density assessed at all sites. We calculated road density as km of road length per km², and road densities ranged

from 0.7 km/km² to 11.8 km/km². In addition, we used hydrology maps (available at http://datagateway.nrcs. usda.gov/) to estimate the number of water bodies surrounding each site within the 1 km buffer. The number of surrounding water bodies ranged from zero to 12. We did not include the other land cover data in our analyses because the land use surrounding water bodies was similar across sites (urban and suburban), with the exception of agricultural land use around the majority of low road density sites.

In each analysis we used QQ-plots to ensure the data were approximately normally distributed. We used a model selection approach within an information-theoretic framework to determine which factors, if any, influenced turtle relative abundances and sex ratios (Burnham and Anderson, 1998). We ranked models by their Akaike Information Criterion values corrected for small sample size (AIC_C), and considered models to have high support when $\Delta AIC_C < 2$ (Zuur et al. 2009).

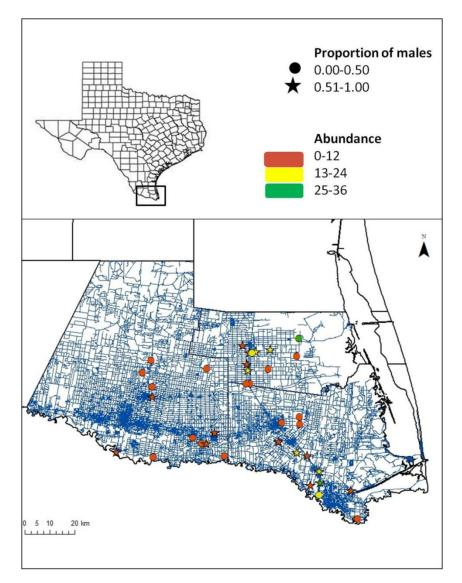


FIGURE 1. Map of the Lower Rio Grande Valley of Texas (LRGV; Cameron, Hidalgo, and Willacy counties shown clockwise from bottom right). The map displays the road network in the study areas and the 36 trapping locations (10 canals and 26 ponds). The sites are color coded by number of captured turtles (red: 0-12; yellow: 13-24; green: 25-36) and shape coded by proportion of males (circle: 0-0.50; star: 0.51-1).

We tested four models: no predictors (i.e., the null model), road density as a predictor, number of water bodies as a predictor, and both road density and number of water bodies as predictors (i.e., the global model). We calculated 85% and 95% confidence intervals (CI) for the model with the highest support to assess significance of model parameters. Although using a 95% CI is conventional, assessing 85% CIs is better suited for model selection based on AIC (Arnold 2010). We assessed relative abundance, sex ratio, and adult size relationships with respect to road density.

We used the total number of captured turtles over the 50 trap day period as our relative abundance metric, testing both total captures and total captures of adult females. Unfortunately, we were unable to estimate total

abundance at sites due to low proportions of recaptures (for traditional mark-recapture models), and variable temporal distributions of trapping effort (for N-mixture models). Although the trap effort in our study was not homogeneously distributed among sites, Brown et al. (2011) found that capture efficiency was not affected by temporal distribution of effort in our study area. However, we note that because this relative abundance metric does not account for potential differences in spatial or temporal detection probability, it could misrepresent true differences among sites. Sex ratio was expressed as the proportion of males at each site. For the sex ratio analysis, we used adult captures only and excluded one site where we captured only a single

TABLE 2. Results from a model selection analysis using Akaike Information Criterion, corrected for small sample size (AIC_C), to test the influence of road density (km/km^2) and number of water bodies within a 1 km radius buffer surrounding water bodies on number of Red-eared Slider (*Trachemys scripta elegans*) captures. The model containing only the number of water bodies as a predictor ranked highest, but with little support over the null model.

Predictor	Number of parameters	AIC _C	Delta AIC _C (Δ_i)	AIC_{C} Weight (w_{i})
Water	3	160.391	0.000	0.428
Null	2	160.834	0.443	0.343
Roads+Water	4	162.866	2.475	0.124
Roads	3	163.219	2.828	0.104

TABLE 3. Results from a model selection analysis using Akaike Information Criterion, corrected for small sample size (AIC_c), to test the influence of road density (km/km²) and number of water bodies within a 1 km radius buffer surrounding water bodies on sex ratio of Redeared Sliders (*Trachemys scripta elegans*). The model containing only the road density as a predictor ranked highest, but with little support over the null model.

Predictor	Number of parameters	AIC _C	Delta AIC _C (Δ_i)	AIC_{C} Weight (w_{i})
Roads	3	-75.290	0.000	0.422
Null	2	-74.922	0.367	0.351
Roads+Water	4	-72.692	2.598	0.115
Water	3	-72.630	2.660	0.112

juvenile turtle. For the adult size analyses, we computed the mean carapace length for each sex at each site and used this value as our response variable. We did not include recaptures in any analyses. We conducted all statistical analyses using program R 2.7.2 (The R Foundation for Statistical Computing, Vienna, Austria).

RESULTS

Across the 36 sites, total captures of Red-eared Sliders ranged from zero to 36 and female captures

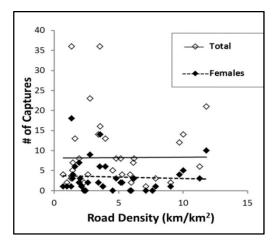


Figure 2. Total number of captured Red-eared Sliders (*Trachemys scripta elegans*) and number of female captures only, in relation to surrounding road density for 36 sites in the Lower Rio Grande Valley (LRGV) of Texas sampled in the summer of 2009. The data indicate no strong relationship between captures and road density.

ranged from zero to 18 (Fig. 2). At two sites we captured zero turtles and at one site we captured a single juvenile. Proportion of males ranged from zero to one among 33 sites. For the total capture analysis, the model containing number of surrounding water bodies as a predictor had the highest support (Table 2). For the sex ratio analysis, the model containing road density as a predictor had the highest support (Table 3; Fig 3). The 95% CIs included zero for both the total capture and sex ratio models, but the 85% CIs did not (0.086-1.381 and 0.003-0.053, respectively), suggesting that a weak relationship exists. Mean female carapace length ranged from 142.9 mm to 254.0 mm, and mean male length ranged from 118.3 mm to 227.0 mm. Neither female (85% CI = -0.044 - 0.009) nor male (85% CI = -4.352 - 0.009)0.711) size was associated with road density (Fig. 4).

DISCUSSION

Roads have been shown to affect freshwater turtle populations through habitat fragmentation and direct road mortality. We studied freshwater turtle demographics across a road density gradient in the LRGV. Our analyses indicated no strong relationships between road density and population demographics of Red-eared Sliders. However, we found weak evidence of skewed sex ratios in high road density areas, which is consistent with previous studies (Aresco 2005; Steen and Gibbs 2004). Earlier studies also reported an increase in movement frequency when wetlands are clustered, and cautioned about potential decreases in turtle abundance due to increased road mortality (Beaudry et al. 2008). Our results did not support this potential; in fact, there indicates a weak relationship ($r^2 = 0.081$) exists between sex ratio and road density.

FIGURE 3. Relationship between sex ratios and road density for Red-

Eared Sliders (Trachemys scripta elegans) at 33 sites in the Lower Rio

Grande Valley (LRGV) of Texas in the summer of 2009. The data

Road Density (km/km²)

5

1.2

1

0.8

0.6

0.4

0.2

0

0

Proportion of Males

surrounding water bodies and turtle abundance.

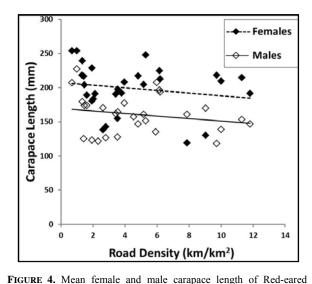
It should be noted that the Red-eared Slider is probably the most adaptable freshwater turtle in the world; it is a species that thrives under a wide variety of environmental conditions (Ernst and Lovich 2009). Therefore, it is possible that Red-eared Sliders in the LRGV have modified their behavior within high road density areas. Rees et al. (2009) concluded that turtles in suburban areas did not use terrestrial habitat as much as turtles in reserves, indicating potential behavioral adaptations that might minimize road mortality. In addition, Beaudry et al. (2008) found that in the areas with busy roads and wetlands on both sides of the road, semi-aquatic turtles do not cross the roads; this could be additional evidence of turtles acclimating to roads but it is also possible that turtles that tend to cross the roads have already been killed and only the sedentary individuals are left.

In some cases increased mortality could be offset by higher reproductive success, either through densitydependent responses or due to higher quality water bodies. For example, reducing the density of individuals in ponds resulted in increased recruitment and survival for Northern Snake-necked Turtles (Chelodina rugosa, Fordham et al. 2009). Similarly, suburban water bodies appeared to be higher quality habitat than water bodies in nature reserves for the Eastern Long-necked Turtle (Chelodina longicollis) in Australia, potentially due to higher productivity (Roe et al. 2011). Finally, Western Pond Turtle (Actinemys marmorata) populations inhabiting high productivity wastewater treatment plants in California had the greatest mean clutch sizes reported for the species and among the fastest growth rates and

Sliders (Trachemys scripta elegans) in relation to road density based on 34 sites in the Lower Rio Grande Valley (LRGV) of Texas sampled in the summer of 2009.

was a weak positive relationship between the number of largest individual sizes reported (Germano 2010). Therefore, although roads in urban environments contribute to direct mortality of turtles and habitat fragmentation, other anthropogenic habitat modifications may increase habitat productivity.

It could be argued that road density is not the best metric for estimating road mortality risk for turtles because it does not explicitly account for traffic levels. Studies have shown that higher traffic can result in increased road mortality for amphibians (Fahrig et al. 1995; Mazerolle 2004) and semi-aquatic turtles (Langen et al. 2012). Unfortunately, we were unable to obtain traffic or human population density information at the scale necessary to test this correlation in our study. However, the highest road density sites were located in heavily urbanized areas with high traffic levels. In contrast, the lowest road density sites were located in rural agricultural areas with correspondingly low overall traffic levels. Thus, although we did not specifically account for traffic in this study, we believe that in our study area this metric was appropriate, and our analyses should have detected road effects on turtle populations if strong relationships existed. The LRGV is a unique region for studying anthropogenic effects on freshwater turtles for three reasons: substantial commercial turtle harvest in the 1990s (Ceballos and Fitzgerald 2004), rapid human population growth (i.e., the human population increased by 119% between 1981 and 2007 [U.S. Census Bureau 1992, 2008]), and available historic survey data (Grosmaire 1977). The results of our previous work (Brown et al. 2011a; Brown et al. 2012) indicated a significant decrease in turtle abundance in the LRGV and suggested that these changes were likely driven by commercial harvest and habitat alteration (e.g.



10

15

decreasing water levels at wildlife refuges to manage for waterfowl and shorebirds). Because we did not find strong evidence for a road-effect in this study, we believe our results lend further support to these previous findings (i.e., Brown et al. 2011a; Brown et al. 2012).

Acknowledgments.—We thank the public and private agencies and landowners who allowed us to conduct this research on their properties. Amanda Schultz, Bei DeVolld, and Joseph Flores assisted in trapping and data collection. Max Pons, Jr. and the Nature Conservancy of Texas provided housing. The Texas Parks and Wildlife Department provided funding for this study and the larger freshwater turtle assessment in Texas. We conducted this research under Texas Parks and Wildlife Department permit SPR-0102-191. Trapping and handling methods were approved by the Texas State University-San Marcos Institutional Animal Care and Use Committee (Protocol No. 0715 0428 07).

LITERATURE CITED

- Andrews, K.M., J.W. Gibbons, and D.M. Jochimsen. 2008. Ecological effects of roads on amphibians and reptiles: a literature review. Herpetological Conservation 3:121–143.
- Aresco, M.J. 2005. The effect of sex-specific terrestrial movements and roads on the sex ratio of freshwater turtles. Biological Conservation 123:37–44.
- Arnold, T.W. 2010. Uninformative parameters and model selection using Akaike's information criterion. Journal of Wildlife Management 74:1175–1178.
- Ashley, E.P., and J.T. Robinson. 1996. Road mortality of amphibians, reptiles and other wildlife on the long point causeway, Lake Erie, Ontario. Canadian Field-Naturalist 110:403–412.
- Beaudry, F., P.G. deMaynadier, and M.L. Hunter Jr. 2008. Identifying road mortality threat at multiple spatial scales for semi-aquatic turtles. Biological Conservation 141:2550–2563.
- Bowne, D.R., Bowers, M.A., Hines, J.E. 2006. Connectivity in an agricultural landscape as reflected by interpond movements of a freshwater turtle. Conservation Biology 20:780–791.
- Brown, D.J., V.R. Farallo, J.R. Dixon, J.T. Baccus, T.R. Simpson, and M.R.J. Forstner. 2011a. Freshwater turtle conservation in Texas: harvest effects and efficacy of the current management regime. Journal of Wildlife Management 75:486–494.
- Brown, D.J., I. Mali, and M.R.J. Forstner. 2011b. No difference in short-term temporal distribution of trapping effort on hoop-net capture efficiency for freshwater turtles. Southeastern Naturalist 10:245–250.
- Brown, D.J., A.D. Schultz, J.R. Dixon, B.E. Dickerson, and M.R.J. Forstner. 2012. Decline of Red-eared

Sliders (*Trachemys scripta elegans*) and Texas Spiny Softshells (*Apalone spinifera emoryi*) in the lower Rio Grande Valley of Texas. Chelonian Conservation and Biology 11:138–143.

- Burnham, K.P., and D.R. Anderson. 1998. Model Selection and Inference: A Practical Theoretic Approach. Springer-Verlag, New York, NY, USA.
- Cagle, F.R. 1939. A system of marking turtles for future identification. Copeia 1939:170–173.
- Carr, L.W., and L. Fahrig. 2001. Effect of road traffic on two amphibian species of differing vagility. Conservation Biology 15:1071–1078.
- Ceballos, C.P., and L.A. Fitzgerald. 2004. The trade in native and exotic turtles in Texas. Wildlife Society Bulletin 32:881–892.
- Coffin, A.W. 2007. From roadkill to road ecology: a review of the ecological effects of roads. Journal of Transport Geography 15:396–406.
- Congdon, J.D., A.E. Dunham, and R.C. van Loben Sels. 1993. Delayed sexual maturity and demographics of Blanding's Turtles (*Emydoidea blandingii*): implications for conservation and management of long-lived organisms. Conservation Biology 7:826– 833.
- Congdon, J.D., Dunham, A.E., and van Loben Sels, R.C. 1994. Demographics of Common Snapping Turtles (*Chelydra serpentina*): implications for conservation and management of long lived organisms. American Zoology 34:397–408.
- DeCatanzaro, R., and P. Chow-Fraser. 2010. Relationship of road density and marsh condition to turtle assemblage characteristics in the Laurentian Great Lakes. Journal of Great Lakes Research 36:357– 365.
- Ernst, C.H., and J.E. Lovich. 2009. Turtles of the United States and Canada. The John Hopkins University Press, Baltimore, Maryland, USA.
- Fahrig, L., J.H. Pedlar, S.E. Pope, P.D. Taylor, and J.F. Wegner. 1995. Effect of road traffic on amphibian density. Biological Conservation 73:177–182.
- Forman, R.T.T., and L.E. Alexander. 1998. Roads and their ecological effects. Annual Review of Ecology and Systematics 29:207–231.
- Forman, R.T.T. 2000. Estimate of the area affected ecologically by the road system in the United States. Conservation Biology 14:31–35.
- Forman, R.T.T., D. Sperling, J.A. Bissonette, A.P. Clevenger, C.D. Cutshall, V.H. Dale, L. Fahrig, R. France, C.R. Goldman, K. Heanue, et al. 2003. Road Ecology: Science and Solutions. Island Press, Washington DC, USA.
- Fordham, D.A., A. Georges, and B.W. Brook. 2009. Experimental evidence for density dependent responses to mortality of Snake-necked Turtles. Oecologia 159:271–281.

- Foster, M.L., and S.R. Humphrey. 1995. Use of highway underpasses by Florida Panthers and other wildlife. Wildlife Society Bulletin 23:95–100.
- Germano, D.J. 2010. Ecology of Western Pond Turtles (*Actinemys marmorata*) at sewage treatment facilities in the San Joaquin Valley, California. Southwestern Naturalist 55:89–97.
- Gibbs, J.P., and D.A. Steen. 2005. Trends in sex ratios of turtles in the United States: implications of road mortality. Conservation Biology 19:552–556.
- Gibbons, J.W., and J.L. Greene. 1990. Reproduction in the slider and other species of turtles. Pp. 124–134 *In* Life History and Ecology of the Slider Turtle. Gibbons, J.W (Ed.). Smithsonian Institution Press, Washington, DC USA.
- Gibbons, J.W., J.L. Greene, and J.D. Congdon. 1990. Temporal and Spatial Movement Patterns of Sliders and Other Turtles. Pp. 201–215 *In* Life History and Ecology of the Slider Turtle. Gibbons, J.W (Ed.). Smithsonian Institution Press, Washington, D.C, USA.
- Graham, T., A. Georges, and N. McElhinney. 1996. Terrestrial orientation by the Eastern Long Necked Turtle, *Chelodina longicollis*, from Australia. Journal of Herpetology 30:467–477.
- Grosmaire, E.K. 1977. Aspects of the natural history of freshwater turtles within the Lower Rio Grande Valley of Texas. M.Sc. Thesis, Texas A&M University, College Station, Texas, USA. 114 p.
- Haxton, T. 2000. Road mortality of Snapping Turtles, *Chelydra serpentina*, in central Ohio during their nesting period. Canadian Field-Naturalist 114:106–110.
- House, W.J., I.M. Nall, and R.B. Thomas. 2010. Interpond movements of Western Painted Turtles (*Chrysemys picta*) in east-central Kansas. Southwestern Naturalist 55:403–410.
- Klemens, M.W. 2000. Turtle Conservation. Smithsonian Institution Press, Washington and London.
- Langen, T.A., K.M. Ogden, and L.L. Schwarting. 2009. Predicting hot spots of herpetofauna road mortality along highway networks. Journal of Wildlife Management 73:104–114.
- Langen, T.A., K.E. Gunson, C.A. Scheiner, and J.T. Boulerice. 2012. Road mortality in freshwater turtles: identifying causes of spatial patterns to optimize road planning and mitigation. Biodiversity Conservation 21:3017–3034.
- Marchand, M.N., and J.A. Litviatis. 2004. Effects of habitat features and landscape composition on the population structure of a common aquatic turtle in a region undergoing rapid development. Conservation Biology 18:758–767.
- Mazerolle, M.J. 2004. Amphibian road mortality in response to nightly variations in traffic intensity. Herpetologica 60:45–53.

- Morreale, S.J., J.W. Gibbons, and J.D. Congdon. 1984. Significance of activity and movement in the Yellowbellied Slider Turtle (*Pseudemys scripta*). Canadian Journal of Zoology 62:1038–1042.
- Oxley, D.J., M.B. Fenton, and G.R. Carmody. 1974. The effects of roads on populations of small mammals. Journal of Applied Ecology 11:51–59.
- Patrick, D.A., and J.P. Gibbs. 2010. Population structure and movements of freshwater turtles across a roaddensity gradient. Landscape Ecology 25:791–801.
- Rees, M., J.H. Roe, and A. Georges. 2009. Life in suburbs: behavior and survival of a freshwater turtle in response to drought and urbanization. Biological Conservation. 142:3172–3181.
- Roe, J.H., A.C. Brinton, and A. Georges. 2009. Temporal and spatial variation in landscape connectivity for a freshwater turtle in a temporarily dynamic wetland system. Ecological Applications 19:1288–1299.
- Roe, J.H., M. Rees, and A. Georges. 2011. Suburbs: dangers or drought refugia for freshwater turtle populations? Journal of Wildlife Management 75:1544–1552.
- Ryan, T.J., C.A. Conner, B.A. Douthitt, S.C. Sterrett, and C.M. Salsbury. 2008. Movement and habitat use of two aquatic turtles (*Grapthemys geographica* and *Trachemys scripta*) in an urban landscape. Urban Ecosystems 11:213–225.
- Schubauer, J.P., J.W. Gibbons, and J.R. Spotila. 1990. Home range and movement patterns of slider turtles inhabiting par pond. Pp. 223–232 *In* Life History and Ecology of the Slider Turtle. Gibbons, J.W. (Ed.) Smithsonian Institution Press, Washington, DC, USA.
- Sokal, R.R., and F.J. Rohlf. 1995. Biometry: The Principle and Practice of Statistics in Biological Research. 3rd Edition. Freeman, New York, NY, USA.
- Steen, D.A., and J.P. Gibbs. 2004. Effects of roads on the structure of freshwater turtle populations. Conservation Biology 18:1143–1148.
- Steen, D.A., M.J. Aresco, S.G. Beilke, B.W. Compton, E.P. Condon, C.K. Dodd Jr., H. Forrester, J.W. Gibbons, J.L. Greene, G. Johnson, et al. 2006. Relative vulnerability of female turtles to road mortality. Animal Conservation 9:269–273.
- Steen D.A., J.P. Gibbs, K.A. Buhlmann, J.L. Carr, B.W. Compton, J.D. Congdon, J.S. Doody, J.C. Godwin, K.L. Holcomb, D.R. Jackson, et al. 2012. Terrestrial habitat requirements of nesting freshwater turtles. Biological Conservation 150:121–128.
- Stoner, D. 1925. The toll of the automobile. Science 61:56–57.
- Szerlag, S., and S.P. McRobert. 2006. Road occurrence and mortality of the Northern Diamondback Terrapin. Applied Herpetology 3:27–37.

- Regulations. Title 31, Part 2, Chapter 65, Subchapter O. Texas Register, Austin, Texas, USA.
- Tuberville, T.D., J.W. Gibbons, and J.L. Greene. 1996. Invasion of new aquatic habitats by male freshwater turtles. Copeia 1996:713-715.
- U.S. Census Bureau. 1992. Intercensal Estimates of the Resident Population of States and Counties. http://www.census.gov/popest/archives/1980s/. (Accessed 12 August 2009).
- U.S. Census Bureau. 2008. Annual Estimates of the Population for Counties of Texas: April 1, 2000 to July 1, 2007 (CO-EST2007-01-48). http://www.
- Texas Parks and Wildlife. 2007. Texas Turtle Trombulak, S.C., and C.A. Frissell 2000. Review of ecological effects of roads on terrestrial and aquatic communities. Conservation Biology 14:18-30. census.gov/popest/archives/2000s/. (Accessed 12
 - August 2009). Wiens, J.A. 1989. Spatial scaling in ecology. Functional Ecology 3:385-397.
 - Zuur, A.F., E.N. Ieno, N.J. Walker, A.A. Saveliev, and G.M. Smith. 2009. Mixed effects models and extensions in ecology with R. Springer, New York, New York, USA.




IVANA MALI is a Ph.D. candidate in the Biology Department at Texas State University-San Marcos. She is primarily interested in sustainable harvest of freshwater turtles. She is currently involved in assessing freshwater turtle populations in Texas and evaluating current harvest regimes. (Photographed by Bei DeVolld)



BRIAN E. DICKERSON is a Wildlife Biologist in the U.S. Forest Service, Rocky Mountain Research Station lab in Rapid City, South Dakota. He is currently involved in research aimed at better understanding the rapid spread of invasive plant species and developing the knowledge and tools for managing and sustaining proper function of natural and restored ecosystems to provide ecosystem services and wildlife habitat. (Photographed by Mark Rumble)



DONALD J. BROWN is a Ph.D. candidate in the Biology Department at Texas State University-San Marcos. He is primarily interested in research that contributes to active management of wildlife populations. He is currently investigating the use of fire for managing the Lost Pines ecoregion of Texas, with emphasis on fire as a management tool for recovery of the endangered Houston Toad (Bufo houstonensis). (Photographed by Ivana Mali)



JAMES R. DIXON is a retired Professor of the Department of Wildlife and Fisheries Sciences of Texas A&M University. He is currently continuing his studies of the South American snake genus *Liophis*. (Photographed by James Evans)



MIKE FORSTNER is a Professor in Biology at Texas State University, and the Alexander-Stone Chair in Genetics. He has a B.Sc. from Southwest Texas State University, M.Sc. from Sul Ross State University, and a Ph.D. from Texas A&M University. He has broad interests in the effective conservation of rare taxa, particularly reptiles and amphibians. The students and colleagues working with him seek to provide genetic and ecological data relevant to those conservation efforts. (Photographed by James Stout)